Submitted to Northwestern Energy Wildlife TAC

November 21, 2018

Prepared by:

Randy Scarlett West Zone Wildlife Biologist Hebgen Lake Ranger District US Forest Service

Background

Condition 12 of Appendix B of the FERC Order Issuing New License (issued September 27, 2000) required the permit holder to file a comprehensive bald eagle habitat protection and enhancement plan that included monitoring of bald eagles throughout the term of the license. Components of the plan were to include (but not be limited to) annual surveys to include incubation and activity/occupation associated with existing nest territories, productivity, distribution of nesting pairs, and annual counts of breeding, wintering, and migrating eagles. In addition, under Article 421 of the Updated Five Year (2018 thru 2022) Madison and Missouri River Wildlife and Terrestrial Habitat Plan per Project 2188 License Articles 411, 418, 421, 423, and 424, Northwestern Energy (NWE) committed to continuing to support monitoring of nesting and migrant bald eagles in cooperation with state and federal agencies. If effects become present, NWE committed to focusing attention on these threats through adaptive management.

The bald eagle population around Hebgen Lake and Quake Lake is unique to the Gallatin National Forest; it represents the only breeding population of eagles on the Forest. Local residents and recreationists alike value this population and are concerned over its health and persistence. The long term dataset recording occupancy and productivity of these eagles is invaluable to ongoing management and education efforts regarding bald eagles and their habitat. Baseline monitoring data is the foundation for determining trends and informing management activities in this area. Without baseline data, it would be impossible to evaluate the effects of human activities on wildlife and make informed decisions regarding conservation of the species.

Objective

Monitoring efforts would be focused on two specific objectives: 1) determine productivity and distribution of bald eagle breeding territories on Hebgen Lake, Earthquake Lake, and the Madison River between the lakes; 2) search for new bald eagle territories.

Methods

Monitor Known Nests

In 2018, all known nests in the project area (Hebgen and Earthquake Lakes and the Madison River between the two lakes) were monitored for bald eagle breeding activity.

New Nest Searches

Efforts to locate new nest territories were focused on areas of suspected eagle nesting activity, as determined by observation of adult eagles or reports from the public. Ground observations of bald eagles were performed with a spotting scope and binoculars, and their travels were followed to potential nest areas. A spotting scope and binoculars were also used to conduct searches of suitable habitat for nest structures.

Productivity

Activity at nests was observed from remote vantage points so as to avoid affecting eagle behavior by observer presence.

Each nest was monitored during the four stages of the nesting period, unless it was determined that a nest was not occupied or that breeding failed at some point during the cycle:

- 1. Courtship and Occupancy (2/1 3/31)
- 2. Activity (4/1 4/30)
- 3. Nestling (5/1 5/31)
- 4. Fledgling (6/1 7/15)

To quantify productivity, the number of hatchlings and fledglings was recorded during each observation from the first sign of being hatched to fledging.

Results

Because bald eagle nest locations can be sensitive, no map was prepared for this document. All of the territories monitored for this project are located around Hebgen and Earthquake Lakes or along the stretch of the Madison River between the lakes.

Bald eagle monitoring began on Hebgen Lake in 1977, when the Horse Butte nest was discovered. Since that time, the area has been monitored for bald eagle activity on annual basis. New territories have been discovered over time, and we know of approximately 14 total territories, with 13 that currently have usable nests (i.e., nests that have not fallen or blown out of trees).

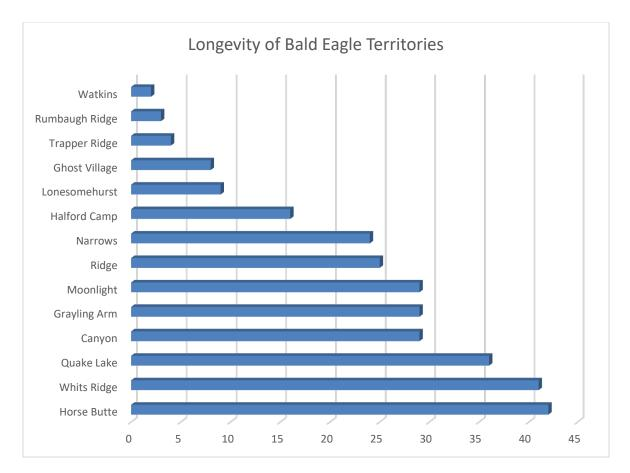


Figure 1 Time span that each territory has been present

Figure 1 depicts the number of years that each territory has been considered "present". For a territory to be considered "present", it must contain at least one usable nest. The Grayling Arm no longer has a nest and is, therefore, no longer considered present. The Horse Butte territory has the longest history in this study area, with the nest having been known to exist since 1977 (42 years). No new nests were discovered during the 2018 field season.

Table 1 lists each territory and associated nests monitored in 2018 and their final status for the year.

Table 1 Territory and Nest Status for 2018

			Year	
Territory	Status - 2018	Nest	Discovered	Status
Canyon	Occupied	Canyon	1990	Occupied; no
				nesting attempt
Ghost Village	Unoccupied	Ghost Village	2011	Nest fell out of tree
	onoccupied	Talbot	2014	Unoccupied
Halford Camp		Halford Camp	2003	Nest may have fallen
	Unoccupied			out of tree
		Beaver Creek Delta	2014	Unoccupied
Horse Butte	2 Elodgod	Horse Butte – 01	1977	Nest tree fell down
	2 Fledged	Horse Butte – 02	2010	2 Fledged
Lonesomehurst	2 Fledged	Lonesomehurst	2010	2 Fledged
Moonlight		Moonlight – 01	1990	No longer exists
	Unoccupied	Moonlight – 02	2009	Unoccupied
Narrows	2 Fledged	Narrows – 01	1995	No longer exists
	2 Fleugeu	Narrows – 02	2012	2 Fledged
Quake Lake	1 Fledged	Quake Lake – 01	1983	1 Fledged
Ridge	Unoccupied	Ridge – 01	1994	Unoccupied
Rumbaugh Ridge	Unoccupied	Rumbaugh Ridge – 01	2014	Unoccupied
Trapper Ridge	Occupied	Trapper Ridge – 01	2014	Occupied; no
				nesting attempt
Whits Ridge	Unoccupied	Whits Ridge	1978	Nest fell out of tree
		Parade Rest	2014	Unoccupied; nest
				partially collapsed
Watkins	1 Fledged	Watkins	2017	1 Fledged

For the rest of this report, data for all monitored territories for all years will be presented.

Table 2 summarizes annual productivity data for each territory, and these data are subsequently depicted in the Figures below.

Territory	# Years Present	# Years Occupied	% of Years Occupied	# Years Successful	% Success of Years Occupied	% Success of Years Present	Total # of Chicks Fledged	# Chicks Fledged/Year of Years Occupied	# Chicks Fledged/Year of Years Present
Canyon	29	22	76%	13	59%	45%	23	1.05	0.79
Ghost Village	8	2	25%	0	0%	0%	0	0.00	0.00
Grayling Arm	18	6	33%	3	50%	17%	4	0.67	0.22
Halford Camp	16	11	69%	5	45%	31%	10	0.91	0.63
Horse Butte	42	41	98%	18	44%	43%	25	0.61	0.60
Lonesomehurst	9	8	89%	7	88%	78%	9	1.13	1.00
Moonlight	29	25	86%	22	88%	76%	35	1.40	1.21
Narrows	24	24	100%	15	63%	63%	24	1.00	1.00
Quake Lake	36	34	94%	23	68%	64%	43	1.26	1.19
Ridge	25	23	92%	13	57%	52%	19	0.83	0.76
Rumbaugh Ridge	3	1	33%	1	100%	33%	1	1.00	0.33
Trapper Ridge	4	4	100%	2	50%	50%	3	0.75	0.75
Whits Ridge	15	11	73%	6	55%	40%	12	1.09	0.80
Watkins	2	2	100%	2	100%	100%	2	1.00	1.00
Average	18.57	15.29	0.76	9.29	62%	49%	15.00	0.91	0.73

Figure 2 shows the number of occupied territories per year since 1977. Overall, this has been an increasing trend, with 7 territories occupied in 2018.

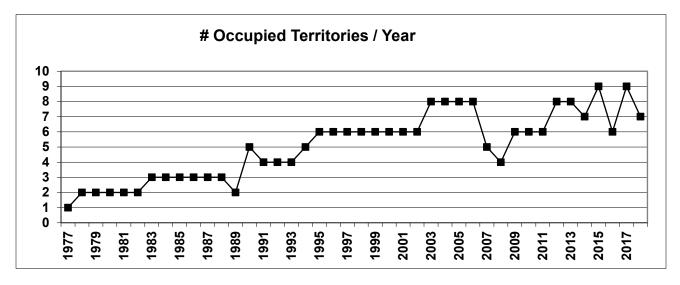


Figure 2 Number of occupied territories per year in the Hebgen Basin

Figure 3 shows the total number of chicks fledged per year since 1977. This trend has slowly increased over time; although, the trend may be leveling off. This may suggest that Hebgen Basin has the capacity to support a certain number of chicks in any given year, despite a greater number of adults.

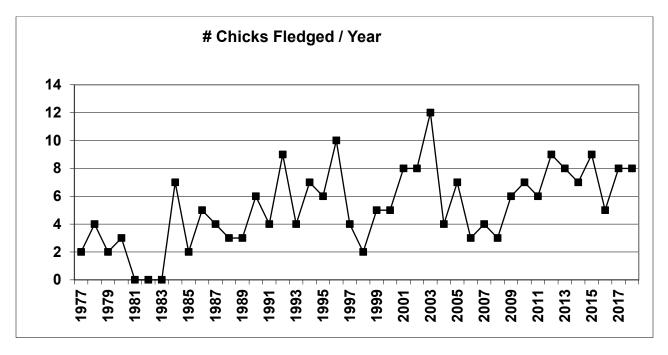


Figure 3 Total number of chicks fledged per year at all territories in the Hebgen Basin

Figure 4 shows the number of chicks fledged per occupied nest over time, a trend that has been slightly decreasing. This also suggests that the basin has the capacity to support a given number of chicks, despite an increasing number of breeding pairs.

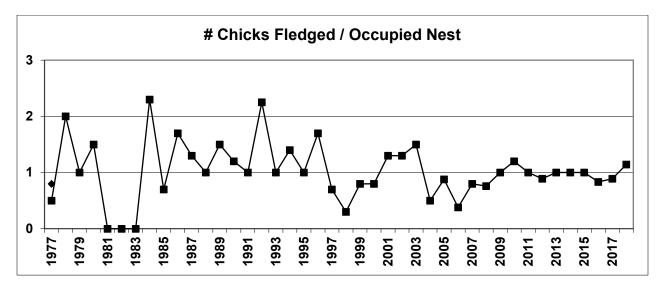


Figure 4 Number of chicks fledged per occupied nest over time

Conclusions

The bald eagle population continues to grow in the Hebgen Basin, and is producing an increasing number of chicks over time. Although pairs are tending to produce fewer chicks per nest each year, the total number of chicks being produced continues to exhibit an increasing trend, but the rate of increase may be leveling off.

This year several of the nests (Narrows and Quake) were filmed for the "Yellowstone Live" program that aired on the National Geographic channel. Past monitoring at the nests allowed us to identify when the chicks were expected to fledge; the narrows nest fledged two chicks during the filming of the program. In addition, vegetation management on Horse Butte is planned under the North Hebgen Multiple Resource Project. Myself and our timber prep crew, along with some helpful direction from Montana FWP, laid out the proposed treatment and marked the stands in the vicinity of the Horse Butte, Narrows, and Ridge nests. The dataset that has been collected over the years will be used to ascertain how successful project layout and design criteria/mitigations in the vicinity of the nests were.

Funding

Funding for this project in 2018 was as follows:

Category	NWE	USFS	Volunteer (In-Kind)	Total
Direct Labor	\$3,275	\$2,800	\$600	\$6,675
Materials	\$0	\$200	\$0	\$200

Vehicle	\$400	\$330	\$100	\$830
Total	\$3,675	\$3,330	\$700	\$7,705